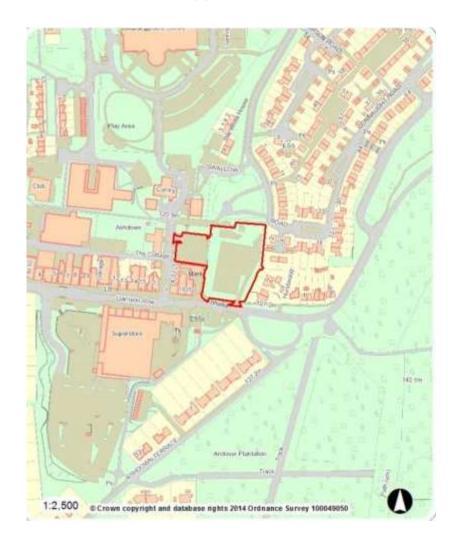


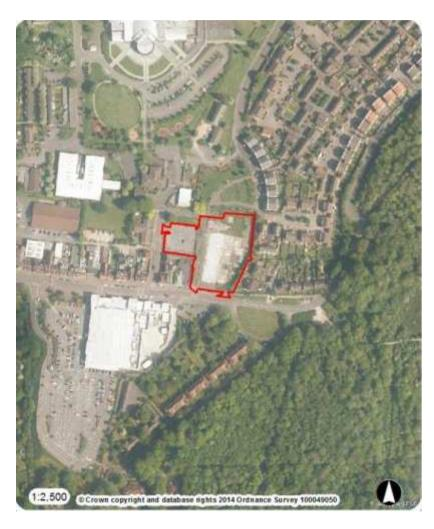
Eastern Area Planning Committee

29th November 2018


7a) 18/02400/FUL Former Naafi, Station Road, Tidworth, Salisbury, SP9 7NR Construction of hardware and DIY store (with associated warehousing and open storage) and 8 residential units, with associated landscaping and parking.

Recommendation: Approve with Conditions





View looking from south west (Station Road) across the front of the site.



View looking north from Station Road



View further across the site from Station Road



View looking across the Drummer Lane car park



Looking away from the site across the car park



Drummer Lane car park



View from the rear looking in the direction of Station Road



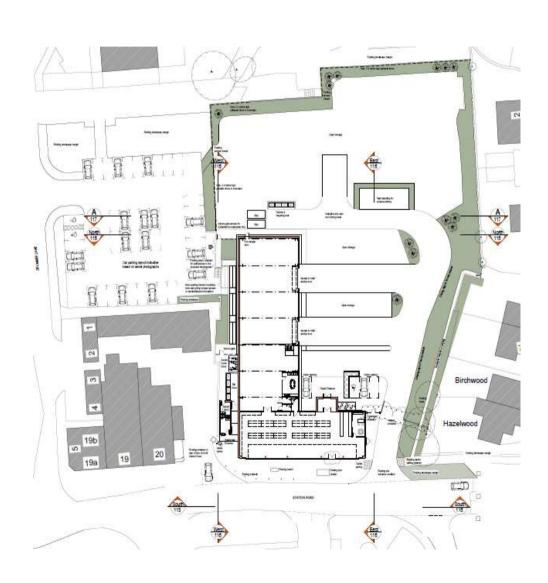
View looking across site towards Station Road



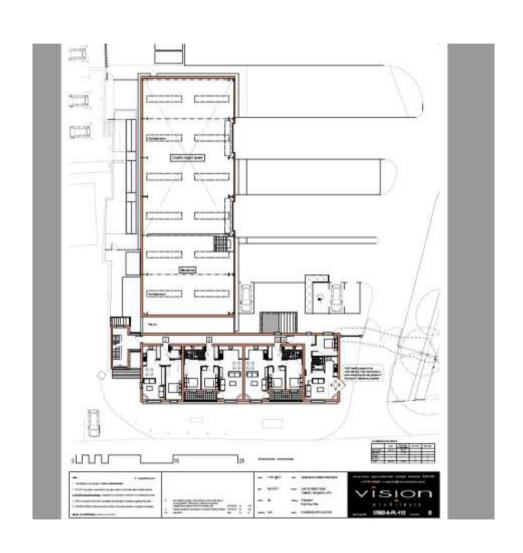
View from Station Road



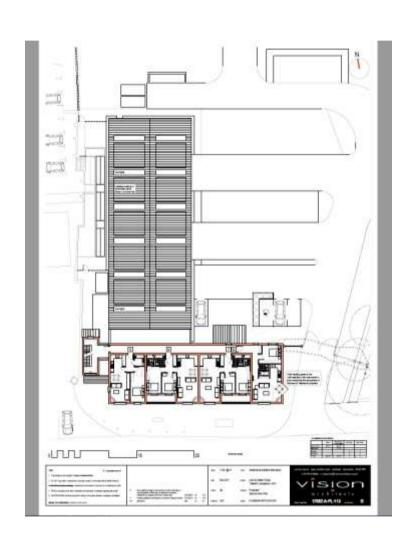
Site plan



First floor plan



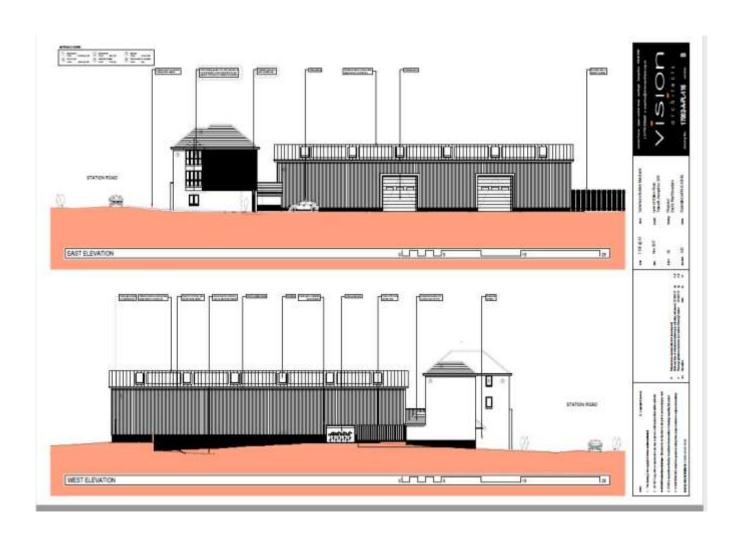
Second floor



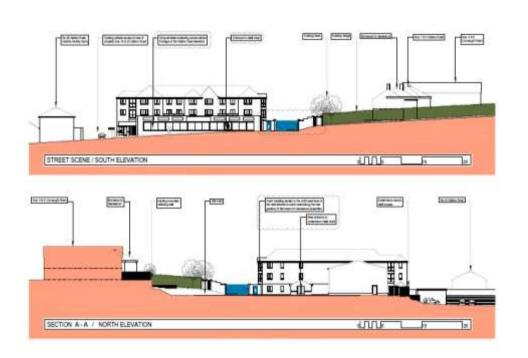
Front and rear elevations



Side elevations



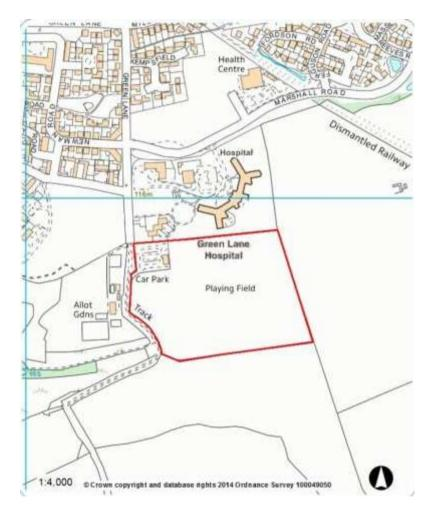
Sections through site





7b) 18/03498/FUL Sports Field, Green Lane, Devizes

Provision of new football pavilion and changing facilities for Devizes Town Council and to form new headquarters for Wiltshire FA. Reconfiguration of car park and newly laid out football pitches **Recommendation: Approve with Conditions**





Site Location Plan

Aerial Photography



View of playing field from north west corner of the site looking south eastwards



View from playing field looking to the north west of the site towards the car park



View of existing car park



View of the northern boundary looking east – there is a pronounced small slope at the car park end that dies away towards the east.



View of the eastern boundary, from the north-eastern corner of the site running south



View of the eastern boundary – it 'bulks up' in the middle and already has a double row of young trees in part of it



View from playing field looking to the southern boundary of the site towards the skatepark



View of Green Lane towards proposed entrance



View of Green Lane at junction with Byron Road approaching the site



View of Marshall Road approaching roundabout with Green Lane exit (route traffic to the site must take)

Full site plan including proposed landscaping





Pavilion Building Elevations



South elevation 1:100 @ A3





Gross internal area 297m2 (3195 Sqft)
Total gross internal area 471m2 (5.069 Sqft)

Changing
Changing
Changing
Changing
Clar
Club ROOM
Entrance

Entrance

Equipment
Store
Services

Pavilion Building Floor Plans

Ground floor plan 1:100

Gross internal area 174m2 (1872 Sqft)



D JEST IN UPDATES RELATED TO ELEVATIONS
C 1402-19 MAINTAND TO ELEVATIONS
E 27 CO M MENOCOD TO CLEVET REQUIREMENTS.
A 37 OL 19-RECREAM



D SEETH UPDATES WELFED TO ESENTIONE

O 14 22 15 AMERICANDES TO CLOWING SERVE UPDATES

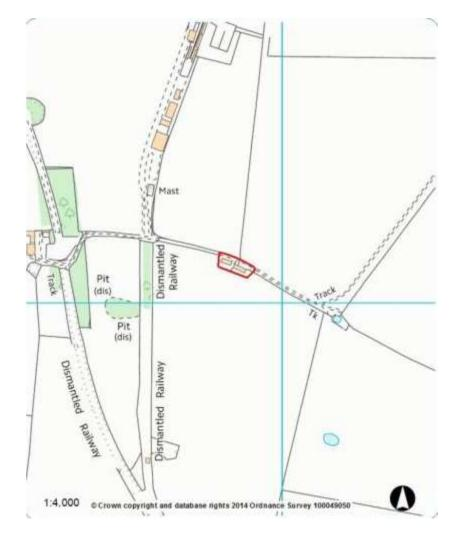
6 OF SETH AMERICAN TO CLOWING MEDICINEMENTS

TENSIONS

7c) 18/05252/FUL Savernake Park Farm, Savernake, SN8 4NE

Change of use of redundant agricultural storage buildings into a flexible events space and associated development

Recommendation: Refuse





Site Location Plan

Aerial Photography




View of South (side) Elevation of Barn No. 2



View of East (end) elevation of Barn No. 2




View inside Barn No. 2




View of roof of Barn No. 2



View of North (side) elevation of Barn No. 1



View of South (side) elevation of Barn No. 1



View of South (side) elevation of Barn No. 1



View of East (end) elevation of Barn No. 1

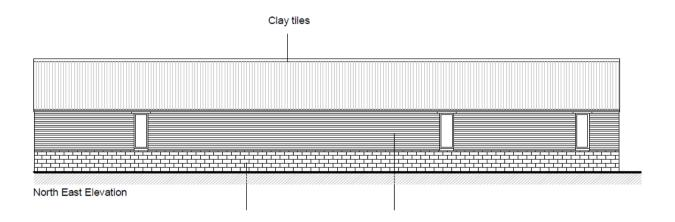


View to the North of the site

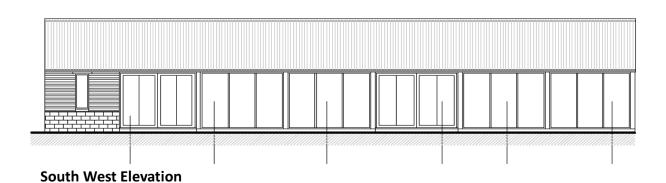


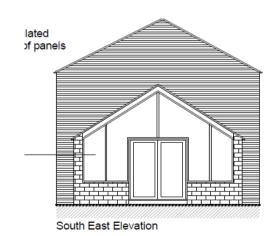
View to the East of the site

Barn 1 – Elevations



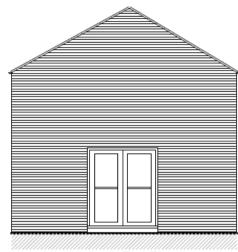




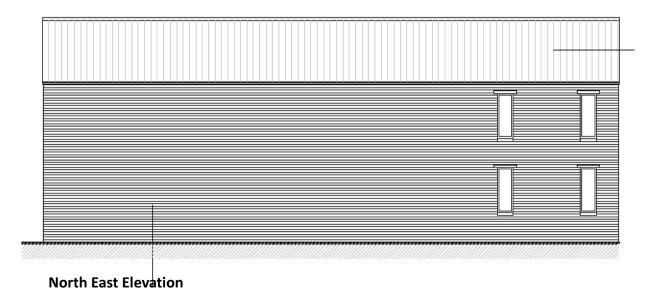


Barn 2 – Elevations

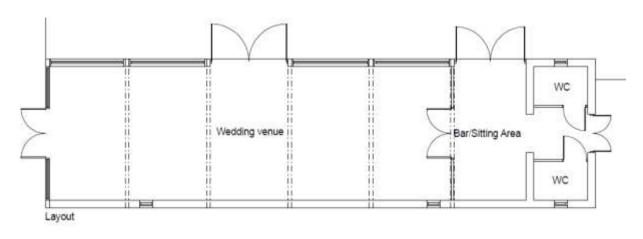




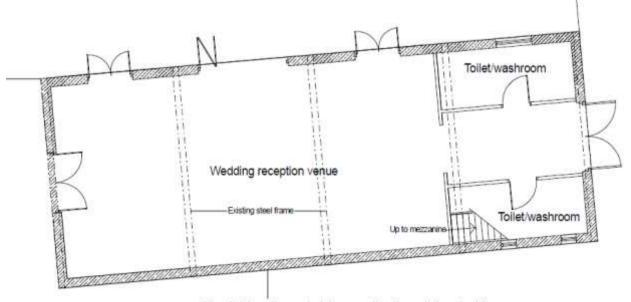
North West & South East Elevation



Barn Floor Plans

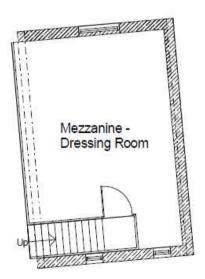


Barn 1 - Floor Plan





Barn 2 - Floor Plan



Barn 2 – Mezzanine Floor Plan



Eastern Area Planning Committee

29th November 2018